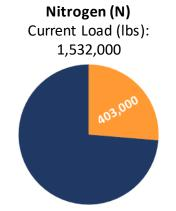
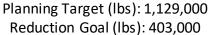
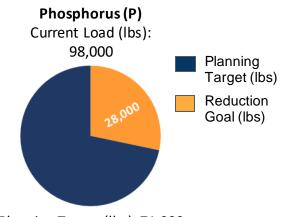
Cambria County, Pennsylvania

Current Conditions

Cambria County is one of 34 counties in Pennsylvania's Chesapeake Bay Watershed that have developed Countywide Action Plans. Current loading rates are 1.53M lbs of nitrogen and 98K lbs of phosphorus annually. By 2025 Cambria County needs to reduce 403K lbs of nitrogen and 28K lbs of phosphorus.



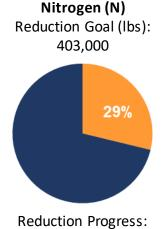




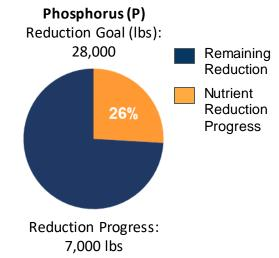
Planning Target (lbs): 71,000 Reduction Goal (lbs): 28,000

Pollutant Reduction Progress

By 2025, Cambria County needs to reduce 403K lbs of nitrogen and 28K lbs of phosphorus. Cambria County has developed a plan to reduce 116K lbs of nitrogen, which is 29% of the goal and 7K lbs of phosphorus, which is 26% of the goal.



116,000 lbs

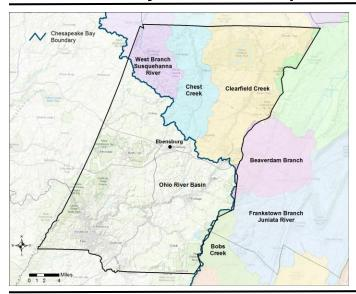


Sector Reductions

Cambria County has identified reductions within three sectors within their planning template: agriculture, developed and natural. Projected land use changes and population changes results in increases within two sectors: septic and wastewater. Cambria County has identified practices that result in total reductions of 116K lbs of nitrogen and 7K lbs of phosphorus.

Sector	Nitrogen (lbs.)	Phosphorus (lbs.)
Agriculture	-119,000	-7,000
Developed	-3,000	-200
Natural	-8,000	-3,000
Septic	+400	-
Wastewater	+14,000	+2,000
Total Reductions	-116,000	-7,000

Cambria County Watershed Map

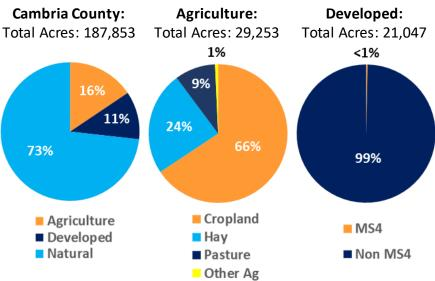


Information About the Watersheds

Cambria County contains 3 major watersheds that drain to the Chesapeake Bay: West Branch Susquehanna River, Chest Creek, and Clearfield Creek. Watersheds in Cambria County have elevated levels of nitrogen, phosphorus, and sediment. Of the 596 total Bay watershed stream miles in Cambria County, approximately 36% have degraded aquatic communities due to causes such as disturbance, siltation (excessive sediment), metals, nutrient pollution and others.

County Land Use:

Cambria County has a total acreage of 187,853 acres in the Bay watershed. Agricultural land represents 16% of the total land with 29,253 total acres. Developed land represents another 11% of the total land in Cambria County. Natural land, which is made up of forests, stream, and wetlands, represents the remaining 73% of the land in Cambria County. Cropland makes up a majority of the Agriculture sector with 19,208 acres. The developed sector is mostly Non-Municipal Separate Storm Sewer Systems (MS4s) (99%) 20,973 acres with a very small portion of MS4s (<1%) 74 acres.



Local Benefits:

Storm events are the number one way for nutrients and sediment to enter waterways. Increased runoff impacts: flooding, water quality, habitat, etc. Pollutants enter the waterways by two methods: overland runoff or leaching into groundwater.



Flooding affects safety, property, infrastructure, and economics.



Cambria County relies on local water sources to supply drinking water to its residents.



Just like humans, Cambria County's live stock depend on clean water.

Learn more and Get Involved

To learn more about the Countywide Action Plans, visit DEPs Countywide Action Plans website: www.dep.pa.gov/pacountywideactionplans.org
To learn more about how to get involved, go to the Join In website



(www.dep.pa.gov/joinpacap.org) to find a contact person for each county.