





Office of Water Management

2014 PA Integrated Water Quality Monitoring and Assessment Report and 2013 Assessment Methods

WRAC Meeting May 14, 2014

2013 Assessment Methods

- Assessment Methods were published for a 60day comment period beginning Sept. 28 and ending Nov. 27, 2013. Presented draft to WRAC on July 12, 2012.
- Comments received by four commenters:
 - Delaware Riverkeeper Network
 - Stroud Water Research Center
 - Pennsylvania Fish and Boat Commission
 - Pennsylvania Coal Alliance



2013 Assessment Methods

- Comments were requested for 15 new or revised protocols.
- The new and revised protocols included:
 - Riffle/Run Freestone Streams IBI
 - Chemistry Bacteriological Evaluations
 - Continuous Instream Monitoring (PDF)
 - Periphyton (PDF)
 - Streambed Sediment (PDF)
 - Surface Water Collection (PDF)
 - Semi-Quantitative Fish Sampling protocol (PDF)
 - Appendix A Sources and Cause Definitions
 - Appendix C1 Habitat (PDF)
 - Appendix C2 Benthic Macroinvertebrates (PDF)
 - Appendix C3 Fish (PDF)
 - Appendix C4 Taxonomic Reference (PDF)




2013 Assessment Methods

- Most comments dealt with the need to clarify how or in what circumstance the methods are used
- Comments mostly addressed the revised freestone riffle/run IBI and Chemistry Evaluation methods.
- Final 2013 Assessment Methods posted April 19, 2013



2014 Integrated Report



Clean Water Act

- Requirement of the Federal Clean Water Act (CWA) Sections 303(d) and 305(b)
 - Section 305(b) requires states to report water quality status of all surfaces waters every two years (even numbered years)
 - Section 303(d) requires states to report from time to time on the status of waters that will not meet water quality standards after application of treatment technology and will require the development of a Total Maximum Daily Load (TMDL) for pollutants



Integrated Report

- Consists of Five Categories
 - Category 1 contains waters attaining all protected uses
 - Category 2 contains waters attaining at least one protected use
 - Category 3 contains waters that have not been assessed or there is insufficient data to make an assessment
 - Category 4 contains waters that are impaired but do not require the development of a TMDL
 - Category 4 has three subsets
 - Category 4A contains impaired waters for which there is an approved TMDL
 - Category 4B contains impaired waters that are expected to attain uses within in a reasonable time frame.
 - Category 4C contains impaired waters not impaired by pollution
 - Category 5 contains waters impaired by a pollutant (303(d) list)



Table 2
Statewide Assessment Summary
A statewide summary of use support status for four water uses in assessed streams

	Aquatic	Fish	Recreational	Potable
	Life Use	Consumption	Use	Water
		Use		Supply Use
Streams (miles)				
Assessed*	83,438	8,203	4,994	3,358
Supporting	67,556	6,211	3,109	3,275
Impaired	9,031	1,280	1,784	71
Approved TMDL**	6,851	712	20	12
Compliance	72			
Pollution***	2,967			
Restored****	72	190	22	49

^{*} Database management to remove assessments from stream lines in lakes and impoundments reduced total miles assessed.

^{****} Stream miles now attaining and removed from Category 5 and placed in Category 1 or 2.



^{**} TMDL miles reported here are only those overlapping impaired segments. A TMDL allocation may include an entire watershed, including streams listed as attained.

^{*** 2,049} miles have both pollution and pollutant problems.

Impaired Waters

- Waters listed in Category 5 require the development of a TMDL within 13 years
- Waters listed in Category 4B typically receive point source discharges.
 - New permit limits are set to allow for the attainment of designated uses and when attainment is documented the water is moved to Category 1 or 2 (attaining one or more uses, or all uses)

Draft 2014 Integrated Report Webpage

The report is available through the DEP Webpage (www.dep.state.pa.us) keyword: "water quality" or directly through the following link http://www.portal.state.pa.us/portal/server.pt/community/water_quality_standards/10 556/Draft Integrated Water Quality Report - 2014/1702856

WAVE website

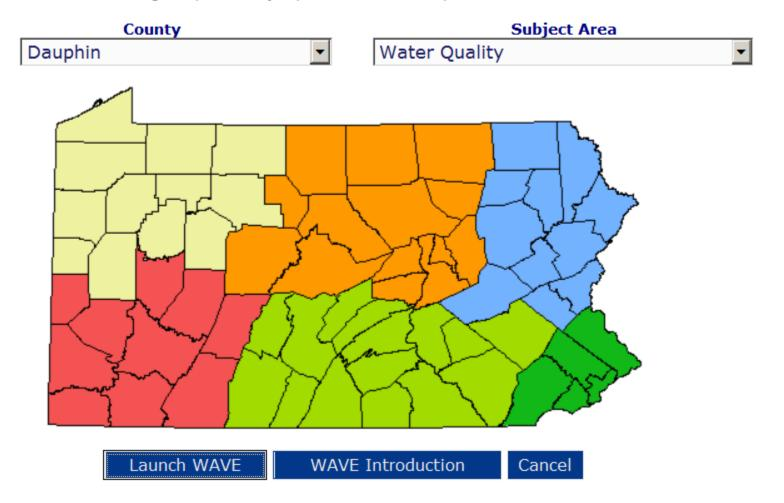


Wave wave tool http://www.wave.dep.state.pa.us/wave/

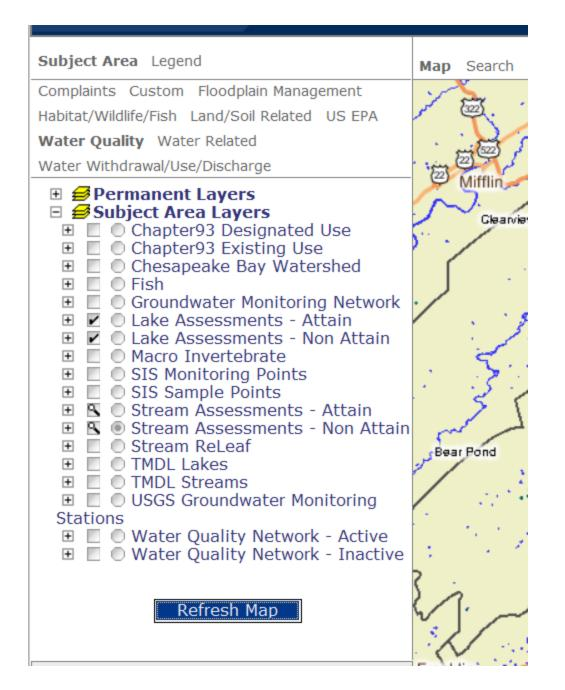


Water Attribute Viewer and Extracts

Google Maps County Zip Code Subbasin Layers







Wave Tool Bar



WAVE Tool Bar

Use the zoom tool to zoom to point of interest.



Use the pan tool to move map to point of interest.



Use the identify tool to identify stream information.





Wave Tool

To find information on a stream – in this example it is Asylum Run in Harrisburg – zoom map to the stream.



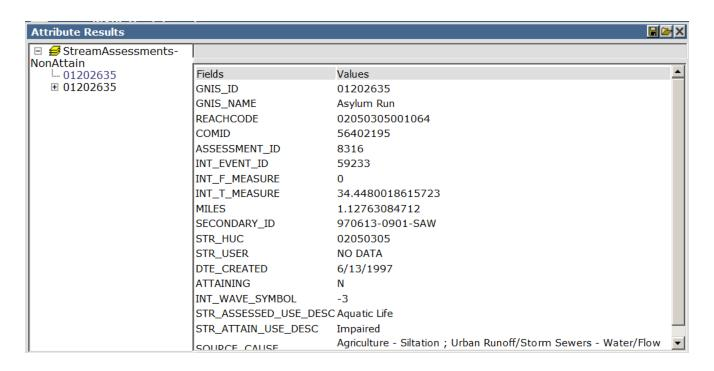


identify icon and click on the stream line.



Wave Tool

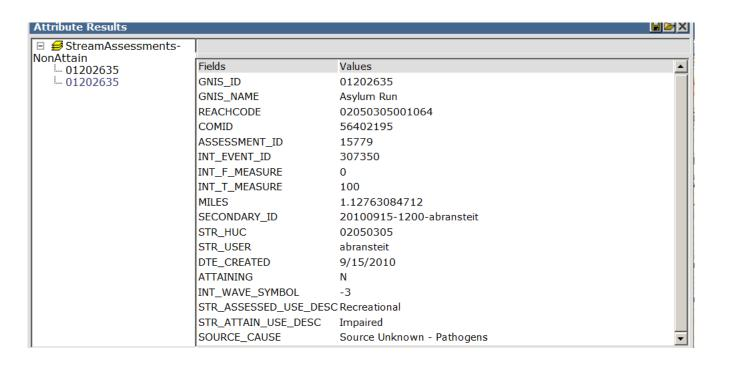
A pop up table appears with the stream information and in this example Asylum Run has two records.



This record indicates that Aquatic Life use was assessed and is impaired. To match this to the Integrated Report use the Assessment_ID, which is 8316 to the Category 5 Report, or in this case Category 4a as there is an approved TMDL for Paxton Creek.

Wave Tool

This record shows that Asylum Creek was also assessed for Recreational Use and it was impaired due to Pathogens.





Waters Impaired by Pollution

- Category 4C
- CWA defines pollution vs. pollutant
 - Pollutants are chemicals like metals, nutrients, organic compounds (PCBs, DDT, etc.), sediment or thermal discharges
 - Pollution is defined as alterations of flow, trash, etc.
- Impairment is not addressed through a TMDL, rather the impairment is addressed through implementation of remediation/restoration plans.

Waters with approved TMDLs

- Category 4A
- TMDL = Waste Load Allocation (WLA) + Load Allocation (LA) + Margin of Safety
 - WLA = point source discharges
 - LA = non-point sources
- These waters have a TMDL(s) for a pollutant of concern.
- If point sources are present permit limits must be consistent with TMDL











Office of Water Management

Gary Walters Chief, Assessment Section 717-783-7964

gawalters@pa.gov